

0 N 🗙

OFF LINES // CH

Unlocking the West's Inaccessible Public Lands

# LANDLOCKED PUBLIC LANDS **ARE LOST OPPORTUNITIES**

The American people are currently locked out of 9.52 million acres\* of our own public lands

adjacent private landowners.

In some cases, isolated parcels of public land are wholly enclosed or "landlocked" by private-land holdings, through which no legal public road or trail passes. In other instances, a checkerboard of land ownership results in public and private parcels meeting corner to corner, and, by most interpretations, state trespass law prevents "corner-crossing" from one piece of public land to another.

Back when private-land permissions were readily acquired, this was not a serious obstacle to sporting access. But as land ownership patterns have shifted, sportsmen and women more and more frequently encounter no-trespassing signs and gated roads, and inaccessible public lands now present a major barrier to hunting and fishing.

In a poll conducted by Responsive Management, half of all respondents identified insufficient access as a factor that diminished their enjoyment of hunting or otherwise discouraged their participation.

So pressing is this concern that the current Secretary of the Interior has twice directed federal agencies to research ways in which access for outdoor recreation on public land-including hunting and fishingcan be improved.

Sportsmen's access is practically synonymous with public land in the American West. According to data collected by the U.S. Fish and Wildlife Service, 72 percent of Western hunters depend on public lands quality places to hunt and fish.

application has the ability to pinpoint his or her location in relation to for decades to come. property boundaries with unprecedented precision. With these tools, sportsmen and women can even utilize public land parcels that are unmarked by any sort of government-issued signage-without the risk of private-land trespass.

\*For more on this figure, see page 04 of this report, or visit unlockingpubliclands.org

Across the West, 9.52 million acres of public lands-from forests and This technology helps us find our way to public-land adventures as prairies to riverbanks and foothills-sit inaccessible. Although these easily as we navigate city streets. It levels the plaving field between lands, which offer some of our nation's best hunting and fishing those of us with the time to scout all summer and those of us who need opportunities, are owned by the American people and managed by to make the most of a single day off. But it also means that hard-won public agencies, they can be accessed only with the permission of easements, access roads, and public land acquisitions provide even more value to the average hunter, who can confidently navigate the often tangled boundaries of the public-private landscape.

> In recent years, locked-up public lands have fueled spirited conversations around campfires and in the sporting press. Surprisingly though, little has been done to understand the full scope of the problem, its effect on our hunting and fishing opportunities, or what it might take to systematically unlock these lands-until now.

Although these lands are owned by the American people and managed by public agencies, they can be accessed only with the permission of adjacent private landowners.

Leveraging the brand's in-house expertise, onX has partnered with the Theodore Roosevelt Conservation Partnership to assess the extent of the landlocked public land problem across thirteen individual states in the American West using today's leading mapping technologies. This report offers the most comprehensive and sophisticated analysis for some or all of their access. And recent innovations in smartphone to date of where locked gates prevent Americans from hunting and and GPS technology have revolutionized the ways that sportsmen find fishing on public land and just how much of that land is inaccessible to the citizens who own it. We also identify the single most important program for securing future public access to landlocked lands, and Now, anyone with an up-to-date handheld GPS or cellphone what decision-makers can do right now to ensure its continued success

## A FRACTURED LANDSCAPE: WESTWARD EXPANSION AND **ITS LASTING EFFECT ON ACCESS**

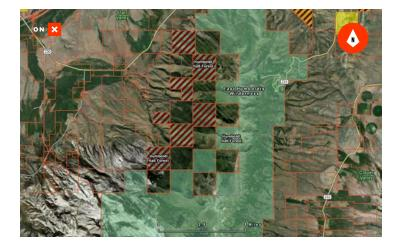
Landlocked public land parcels are a product of history, rooted in the federal government's aggressive land disposal policies of the nineteenth century. For much of America's past, Western lands served as a source of in-kind revenue for the federal government, used at the will of policymakers to achieve their desired aims.

To facilitate the extension of commerce and settlement across the continent, Congress granted railroad companies ownership of alternating sections of land on either side of the tracks, fracturing the landscape into the public-private checkerboard pattern familiar to any Western hunter. The rationale behind this policy was that development spurred by the railroad would double the value of the remaining public lands, which could eventually be sold, negating the cost of the giveaway by the federal government while simultaneously driving private enterprise.

Meanwhile, in the piecemeal division of the public domain through the Homestead Act, public lands that had little economic value went unclaimed, and frequently became closed-in by adjacent private holdings. In other instances, some enterprising Western settlers accumulated so much land that public tracts were entirely surrounded by individual ranches or walled off against natural features like rivers and impassable terrain. Later, the abandonment of homesteaded farms and a high-profile railroad land scandal returned millions of acres of generally isolated and disjointed tracts of land to the Department of the Interior.

The idea of a permanently maintained system of public lands did not take hold until the turn of the twentieth century, when a dedicated model of conservation was championed by the likes of Theodore Roosevelt. It was not until decades later, in 1976, that the Bureau of Land Management, the nation's largest land management agency, shifted fully to a policy of land retention.

Now, we know better than ever before that these resources play a vital role in maintaining a vast \$887-billion outdoor recreation economy, and Americans value our public lands as a means of escaping crowded cities and schedules. In fact, there is a growing need to open overlooked and off-limits public lands to the general public.



Checkboard Landlocked: This section of national forest land-nearly 4.000 acres of which is inaccessible—stretches along the East Humboldt Mountains in northeast Nevada. Note the corner-tocorner alignment of the individual parcels along the western slope.



Isolated Landlocked: The BLM lands shown here fall along the Wyoming-Montana border, in the Powder River Basin northeast of Gillette, Totaling more than 6.000 acres, the two largest, centermost parcels are surrounded on all sides by privately owned ranches.



### HOW IT ALL ADDS UP:

A behind-the-screens look at onX's work to quantify the true scope of the landlocked problem (and the fine print on what was included in this study)

Using its refined data on public lands and roads, onX conducted an The available road data, which was designed to convey information analysis to determine the accessibility of every piece of federal public about road type rather than public access, rendered necessary certain land in the West. This first-of-its-kind, multi-step process produced assumptions: While unmaintained two-track routes are often found the total acreage of all landlocked lands administered by the Bureau of on public lands, rarely do they provide permanent, legal access across Land Management, U.S. Forest Service, U.S. Fish and Wildlife Service, private property to what are otherwise isolated tracts of public land. Bureau of Reclamation, National Park Service, and other federal In most instances, these are access routes controlled by the owner of agencies in thirteen Western states. the surrounding property.

For the purposes of this report, landlocked public lands are defined as Further, comprehensive public easement data is not available for federally managed lands that cannot be accessed directly from a public federal public lands, so there is presently no broad-scale way of road (direct access) and cannot be accessed via adjoining public land distinguishing between the overwhelming majority of primitive routes by way of a public road (indirect access). Only permanent legal access that do not offer legal public access in perpetuity and those few that was considered for this report, but existing access across some private do. Easements can be verified individually by contacting agency land lands may be given at the discretion of the landowner, and in many specialists and county surveyors, however, and that step was taken with places permanent public access is assumed but not proven. Unless the largest public parcels in each state for which the available data such access is legally documented, it was not included in our analysis. raised questions about accessibility.

To create the most comprehensive picture of land ownership, dirt As a result, the overall acreage identified as landlocked represents the roads, and trails in the United States, onX compiles and refines data most accurate assessment possible, but it is reasonable to assume that from a collection of carefully-vetted sources, including county, state, a nominal percentage of these lands do, in fact, have legally-binding and federal agencies, using only the most trustworthy information from easements on unmaintained two-track routes across private land. each after cross-referencing the various data.

various means. All local- and state-owned lands unless research revealed a particular type of property as off-limits to the public—for example, most state school trust lands in Colorado Similarly, islands on lakes, rivers, and oceans without road access are not legally landlocked. so an effort was made to remove the largest islands from the total acreage calculations.

The analysis was further refined through While this effort relied on the best existing Numerous factors particular to individual datasets, road rights-of-way next to public land other instances, road segments are simply missing from the data or their classifications are inaccurate. Furthermore, parcel data is not did not take into account physical or logistical "survey grade" at these scales, and can have barriers that can constrain access to a portion

parcels could not be included in an analysis of by boat or aircraft—or through private property, either because of the landowner's goodwill or due to special access permissions, as with state walk-in programs. Likewise, this report water, seasonal restrictions on road-use, long geographic distances between access points, or extreme topography.

Idaho

Total

Acres

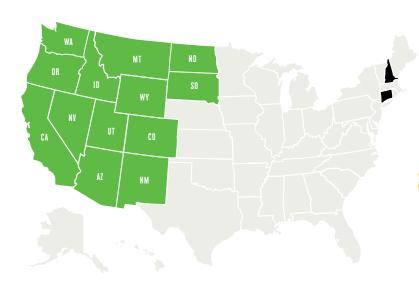
Landlocked

208 K

**New Mexico** 

## 9.52 MILLION ACRES OF PUBLIC LAND-AN AREA GREATER THAN THE SIZE OF **NEW HAMPSHIRE AND CONNECTICUT COMBINED-HAVE NO PERMANENT**, **LEGAL PUBLIC ACCESS**

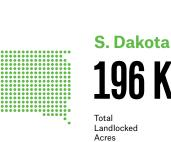
TRCP + onX





**Landlocked Acres** 





Total

Acres

Landlocked





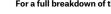






Washington

Total Landlocked Acres






Montana <u>1.52 M</u>

Total Landlocked Acres



Nevada 2.05 M

Total Landlocked Acres



Total

Landlocked Acres

Oregon



Total Landlocked Acres



Tota Landlocked Acres

LOCKED OUT IN...SOUTHEAST MONTANA

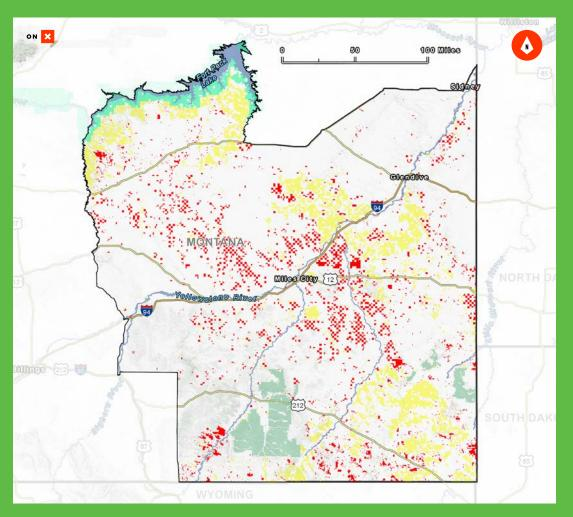
TRCP + on



These landlocked areas represent missed hunting opportunities for sportsmen and women, but the current access situation could also be depriving local communities of potential tourism spending. The breaks, badlands, and plains of southeast Montana are popular destinations for in-state and out-of-state hunters alike, and motels, diners, meat processors, and gas stations in towns like Jordan and Ashland receive a welcome boost in business each fall.

Other sub-regions throughout the West, including eastern Wyoming and northern Nevada, contain similarly high concentrations of landlocked lands. Unlocking inaccessible public lands in these and other areas would both expand hunting opportunities and benefit small-town economies.

Other sub-regions throughout the West, including eastern Wyoming and northern Nevada, contain similarly high concentrations of landlocked lands.



Montana Department of Fish, Wildlife and Parks Region 7 is a mule deer hunter's paradise—but it also contains a disproportionately high percentage of landlocked lands. From the shores of Fort Peck Lake to the Tongue and Powder Rivers, more than 898,000 acres of public land within Region 7 are not accessible, unless permission is granted from an adjacent private landowner.

## A CALL FOR MODERN DATA

As much as these findings identify a clear need for expanded access easements and rights-of-way makes it all but impossible for anyoneto public lands and waters, they also highlight the need for federal land including the agencies themselves-to have a complete understanding management agencies to develop standardized data sets for easements, of where public access exists, or does not exist, across private lands. legal rights-of-way, and established corridors across private land to which the public has binding and legal public access. Many of these Compiling these data and converting them into consistent datasets access is guaranteed by law. This information would also help the

access rights were secured decades ago, and they remain housed would enable private and public entities to create maps that provide locally at land management agency offices in paper and electronic files. sportsmen and women with greater certainty about where public While this report's analysis is based on the most comprehensive road federal agencies and land trusts prioritize acquisition projects that inventory currently available, the lack of readily obtainable data on would open landlocked public lands.

### **Montana FWP Region 7**

- EANDLOCKED IN FWP REGION 7
- USFS
- 🔵 BLM
- CHARLES M. RUSSELL NATIONAL WILDLIFE REFUGE

### Landlocked Federal Acres

898 K

3.89 M

**Total Acres of Federal Land** 

## THE LAND AND WATER **CONSERVATION FUND: THE KEY TO UNLOCKING PUBLIC LANDS**

If policymakers are serious about improving public land access for hunting and fishing, they need to pass a permanent reauthorization of the Land and Water Conservation Fund with full, dedicated annual funding.

Policymakers have limited control over many of the forces shaping land, invested more than \$16 billion in conservation and outdoor hunting and fishing participation in the United States. The increasingly recreation, established new public fishing areas, unlocked previously fast-paced, urbanized, and digitally dependent ways of modern life inaccessible public lands, and enabled the strategic acquisition of have come between Americans and our sporting traditions, and it is additional public lands for the benefit of hunters, anglers, and everyone difficult to address the impact of these changes through funding fixes, who enjoys the outdoors. administrative rulemaking, or legislative action.

**#UNLOCKINGPUBLICLANDS** 

addressed. And if elected officials are serious about improving public more Americans to their best days afield, the program is set to expire land access for hunting and fishing, they need to pass a permanent on September 30, 2018. If this were to occur, conservation groups and reauthorization of the Land and Water Conservation Fund with full, public land management agencies would have limited ability to open dedicated annual funding.

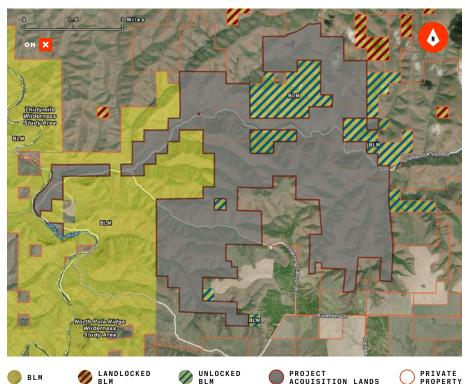
This fund has helped conserve habitat and create public access to hunting and fishing across America for more than fifty years. Better There are a number of groups currently doing excellent work with yet, the program is budget-neutral, relying on revenue generated by LWCF funds. The following examples highlight the types of projects the success of America's energy sector-not taxpayer dollars. Since that could come to a halt if lawmakers fail to act. 1964, the LWCF has opened more than 5 million acres of public

Even though the Land and Water Conservation Fund is the single most Access, however, stands as an immediate issue ready to be powerful tool for opening landlocked public lands and connecting even and expand access to America's public lands, despite the commitment of many public officials to do just that.











The John Day River and its tributaries have long been among the West's In 2014, Western Rivers Conservancy began an ambitious, multipremier destinations for sportsmen and women. Anglers chase world- phase effort to secure permanent public access to the John Day River class steelhead and smallmouth bass in the unique setting of central at Thirtymile Creek and create new recreational access to the wealth Oregon's high desert, and hunters lucky enough to draw a tag for the of public lands above and below the tributary. Working with willing area's elk, mule deer, or bighorn sheep will forever remember their time sellers, WRC purchased two ranches to conserve 11,148 acres of fish on this steep and rugged landscape. and wildlife habitat and enhance public access to the John Day.

Near the small town of Condon, the John Day is joined by Thirtymile In 2018, WRC transferred the first 4,082 acres to the BLM using LWCF Creek, a critical spawning area for some of the watershed's most funding, forever securing access to the river and previously landlocked significant runs of wild steelhead. Up and downstream from Thirtymile BLM parcels. The remaining ranchlands are slated for conveyance to Creek, more than seventy miles of the John Day Wild and Scenic the BLM by early 2019, again using funds from LWCF. In all, WRC's River canyon are flanked on both sides by BLM public lands, offering efforts will add 11,148 acres of public hunting and fishing grounds to the outstanding fishing, hunting, hiking, and boating opportunities. Until public trust, unlock 2,323 acres of entirely landlocked BLM lands, and recently, however, the only direct access to the river in its lower nine improve access to an additional 75,000+ hard-to-reach public acres. miles was controlled by private ranches and reachable only by boat or with adjacent landowner permission.

In all, these efforts will add 11,148 acres of public hunting and fishing grounds to the public trust, unlock 2,323 acres of entirely landlocked BLM lands, and improve access to an additional 75,000+ hard-to-reach public acres.



MIA SHEPPARD

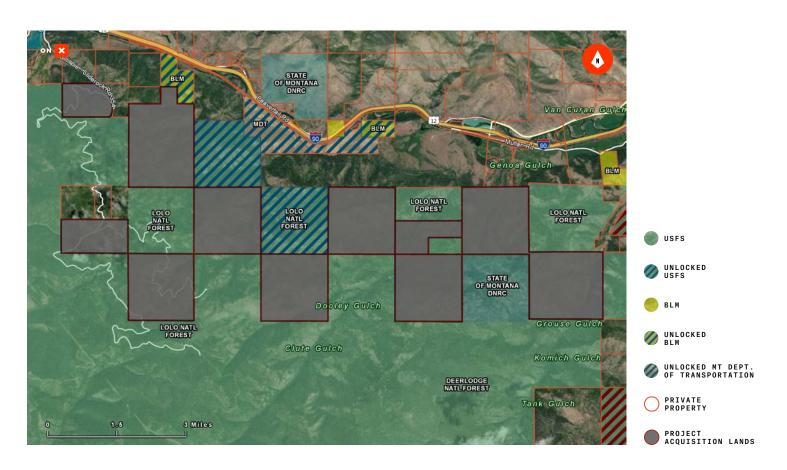
### **LWCF ACCESS SUCCESS STORY:**



## THE BEAVERTAIL-TO-**BEARMOUTH CORRIDOR**



KRISTIN KOVALIK/THE TRUST FOR PUBLIC LAND 🔯



### If the Land and Water Conservation Fund were to Lapse, this checkerboard acquisition project could be put on hold indefinitely.

Just east of Missoula, Montana, the John Long Mountains rise from the southern banks of the Clark Fork River. When the Northern Pacific Railway's tracks stretched across this land nearly 150 years ago, the densely treed hillsides attracted timber companies that cut ties and lumber from parcels acquired through the railroad's land grants. The checkerboarded holdings following the river down the valley are remnants of this history, but these days the slopes draw hunters in pursuit of deer, elk, grouse, and bears, while anglers in driftboats and rafts ply the waters below.

Upstream from the Rock Creek confluence, a ten-mile-long section of that checkerboard land is slated for consolidation into full public ownership under the management of the U.S. Forest Service, thanks to the efforts of the Trust for Public Land. Known as the Beavertail-to-Bearmouth Project, this planned acquisition of parcels from the Stimson Lumber Company will secure valuable wildlife habitat from potential fragmentation and development, and it will enhance public access in an area where some parcels lack public roads.

The Beavertail-to-Bearmouth Project is currently the Forest Service's highest-ranking LWCF priority in the country, and has already added 640 new acres to the Lolo National Forest, eliminating the potential for sportsmen and women to be denied future access to more than 1,900 acres of public land. The project's second phase, an acquisition of another 6,140 acres, has been proposed for funding in Fiscal Year 2019, after the LWCF reauthorization deadline. These federal dollars would ensure that public-land hunters and anglers have guaranteed access to more than fifty miles of roads stretching east across the forest into the Flint Creek Valley, as well as to the numerous drainages and streams rolling down to the Clark Fork. But if the Land and Water Conservation Fund were to lapse, this checkerboard acquisition project could be put on hold indefinitely.



LIZ BRADLEY & DAN CROCKETT

JOIN US. LET YOUR LAWMAKERS KNOW THAT THE FUTURE OF PUBLIC LAND ACCESS DEPENDS ON THE LAND AND WATER CONSERVATION FUND. WE ARE THE RIGHTFUL OWNERS OF 9.52 MILLION INACCESSIBLE PUBLIC ACRES, AND SPORTSMEN AND WOMEN WON'T STAND TO SEE THE BEST TOOL FOR UNLOCKING THESE LANDS CAST ASIDE.

To learn more and take action, go to unlockingpubliclands.org

# ABOUT TRCP AND ONX



The Theodore Roosevelt Conservation Partnership is a coalition of leading hunting, fishing, and conservation organizations, individual grassroots partners, and outdoor related businesses. Our mission

is to guarantee all Americans quality places to hunt and fish. The TRCP works with its partners to preserve the traditions of hunting and fishing in America by expanding access, conserving fish and wildlife habitat, and increasing funding for conservation and wildlife management.



The mission behind onX is to always know where you stand: to give outdoor enthusiasts more information about

their surroundings than they ever thought possible. onX strives to create the most complete, current, and accurate mapping information available, including land ownership, roads, trails, and other access-related data. By providing people the most up-to-date data and GPS technology in the palm of their hand, onX seeks to help people have the best outdoor experiences possible.